

Zone A

Chadwick Gaskell Marie Jahoda Meeting House

Zone B

Bragg

Halsbury

John Crank

Zone C **Arts Centre Bannerman Centre Hamilton Centre Print and Design** Lecture Centre Michael Sterling Heinz Wolff Wilfred Brown

Zone D

Antonin Artaud Howell Joseph Lowe Medical Centre Tower A Tower B Tower C and D

Zone E

Indoor Athletics Centre **Eastern Gateway** Lancaster Suite Mary Seacole **Sports Centre** St Johns

Zone G

Brunel Science Park Elliott Jaques Gardiner Russell

Zone F

Accommodation Office **Counselling Service Housing Office**

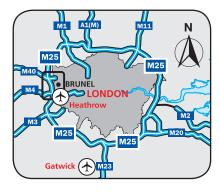
Sports Pavilion



Map last updated 17/11/14 To download the latest version visit www.brunel.ac.uk/about/campus/ directions

Display

U1, U2, U4, U7



Getting to Brunel University London

BY BUS

From Heathrow Central: A10 "Heathrow Fast", every 15 minutes, journey time approx 25 minutes (alight Hillingdon Rd at 'The Greenway' and use footpath to campus).

From Stockley Park: A10 "Heathrow Fast" as above, journey time approx 10 minutes.

From West Drayton railway station:

U3 (alight Cleveland Road)
U1 (alight Kingston Lane)
222 (alight Cowley Road and use path via Zone A, see campus map).

From Uxbridge (underground) station:

U3 (alight Cleveland Road) U1 (to West Drayton) U4 and U7 (alight Kingston Lane) 222 and U5 (alight Cowley Road and use path via Zone A, see campus map).

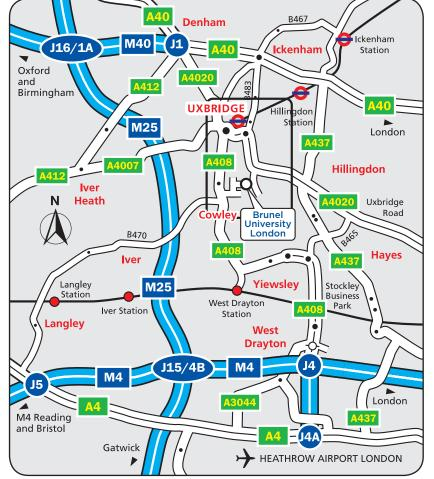
BY UNDERGROUND

(Transport for London) For Uxbridge Station take the Metropolitan Line from central London (and Piccadilly Line during peak hours). Then take a taxi, or bus U1, U3, U4 or U7. (Alternatively use the 1-mile walking route shown on the right.)

BY RAIL

West Drayton (First Great Western Link) is the nearest main-line station (approx 1.5 miles from the campus). Services from London Paddington or the West (Bristol). From West Drayton station take a bus towards Uxbridge: 222 (alight Cowley Road), U5 (alight Station Road), U3 (alight Cleveland Road) or U1 (alight Kingston Lane).

West Ruislip Station (Chiltern Railways) is the main-line service from London Marylebone and the North (Aylesbury, Banbury and Birmingham) and is approximately 4 miles from the campus. From West Ruislip Station take the UI bus towards West Drayton, alight Kingston Lane.



BY ROAD Entry by car is via Kingston Lane only.

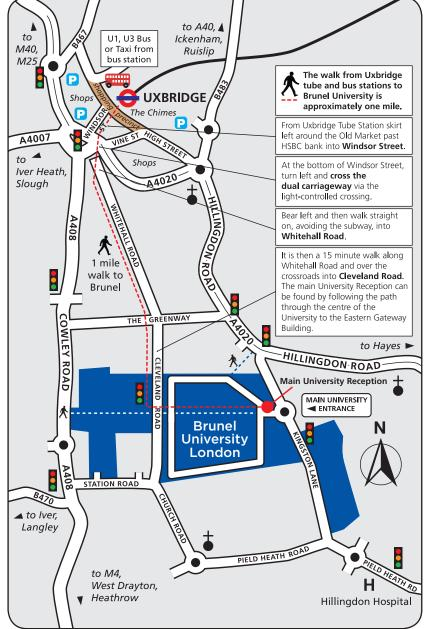
Please do not use UB8 3PH in any satnav devices as these service providers have not yet adjusted their directions to the new vehicular entrance in Kingston Lane. Parking on the Uxbridge Campus and in the local area is very restricted. Barriers control access to the site and all vehicles must display a valid permit. On arrival, visitors may apply for a permit for the day from the main Reception Desk in the Eastern Gateway Building. In addition, pay-and-display parking is available on site.

Parking Charge Notices will be issued for illegally parked vehicles.

M4: Leave M4 at Junction 4 and follow signs to Uxbridge (A408). Straight across first set of traffic lights, continue on

A408, crossing four roundabouts. Turn right at the next set of major traffic lights. Continue ahead to next set of lights and, almost immediately, take the right filter lane at second set of traffic lights into Station Road. Continue straight on into Church Road and take the first exit at a mini-roundabout into Pield Heath Road. Turn left into Kingston Lane and left into the University. Follow signs for main Reception as you enter the campus.

A40/M40: At Swakeleys Roundabout take B483 exit to Uxbridge. Follow signs across two mini-roundabouts. At major roundabout bear left onto A4020 (Brunel sign), straight ahead at the first lights, then almost immediately take second right filter turn onto Kingston Lane (signposted Brunel). The main entrance to Brunel is right at the next roundabout.



Follow signs for Main Reception as you enter the campus.

M25: (From North or South) Join M40 or M4 then see above.

VISITOR PARKING FOR DISABLED BLUE BADGE HOLDERS

Accessible parking bays are available at various locations around the campus. Please collect a permit on arrival from Main Reception, Eastern Gateway Building.